Improving Your Watershed Plans with Maps and Community Involvement





Daniel Nutsford daniel.nutsford@abley.com

Insightful solutions. Empowering advice.

Our Watershed Plans

A detailed review of the 10 integrated watershed catchments throughout the Auckland region








Watershed Plans (WPs)

- Watershed: An area of land that drains or sheds into a receiving waterbody such as lake, river or harbour.
- Watershed Management: The process of implementing land use practices and water management practices within a watershed to protect and improve the quality of water and other natural resources.
- Watershed Management Planning: A planning process which forms a blueprint outlining how to best protect and improve natural resources within a watershed. Governments, local authorities, businesses and individuals are all part of the plan.

Community Driven Watershed Plans

- "...must be an *all-inclusive*, *community-driven* process designed to deal with the *issues* and *problems* in that watershed."
- "...planning process must be *transparent* and open to participation by all interested parties in order to build community buy-in and support for the process and the management plan."
- "...communications strategy is vital to keep residents informed and up to date throughout the planning process."



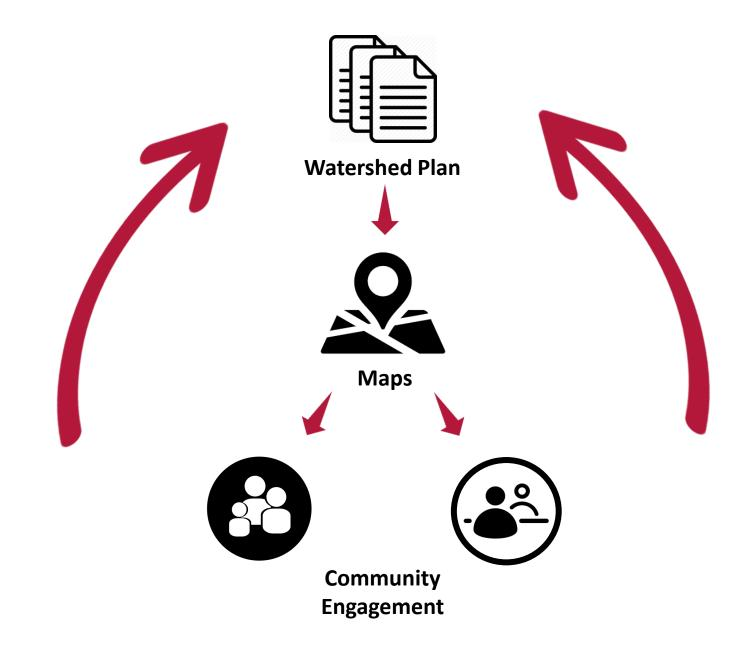
A Guide to Watershed Planning on Prince Edward Island - 2016

Why Use Maps?

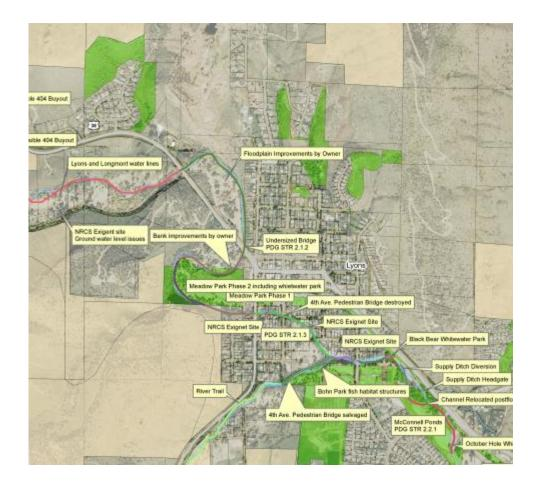
- Watershed plans are spatial
 - Different *things* happen in different *places*
 - The *where* is just as important as the *what*

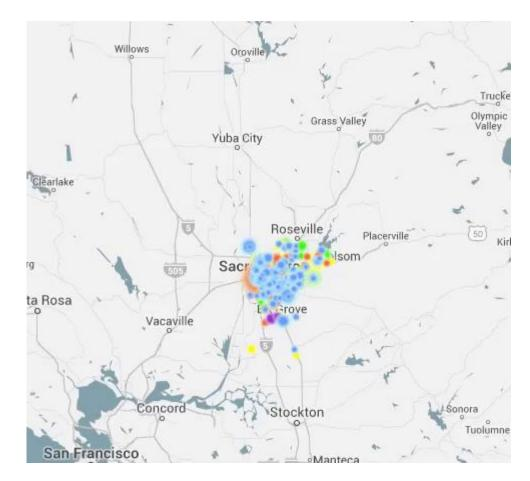
Why Use Maps?

- Maps are effective
 - Effectively *view* and *share spatial data*
 - Effectively *summarise* information within a *spatial context*
 - Effectively highlight *spatial* and *temporal trends*
 - Effectively engage with an audience



Maps: Static vs Interactive





Static Maps

- Difficult to update, making data currency problematic
- Difficult or expensive to distribute
- Can only contain a limited amount of information
- Technical content can be difficult to consume
- Often paper based resulting in multiple copies with different versions
- Difficult to collate feedback

Interactive Maps

- Interactive and engaging
- Can hold a lot of information in one place
- Easy to keep up-to-date with automated workflows
- Suitable platform for temporal mapping
- Integrate with connected devices (IoT)
- Easily Incorporate 3rd party data in a variety of formats

Demos

Summary

- Community involvement is a key component of the watershed management planning process
- Modern interactive maps can be used to facilitate community involvement
- Modern online maps can be used alongside emerging technologies which are already changing the way things are done

Questions?

Daniel Nutsford daniel.nutsford@abley.com



Demos

- <u>https://geomapspublic.aucklandcouncil.govt.nz/viewer/index.html</u>
- <u>http://interpret.maps.arcgis.com/apps/Cascade/index.html?appid=6654888428094fecb5ad1</u>
 <u>d07f570f84f</u>
- <u>http://interpret.maps.arcgis.com/apps/opsdashboard/index.html#/0c5904bd838f4bbfbe7db76</u>
 <u>4df2fe05c</u>
- https://survey123.arcgis.com/share/bf153a3aa2094b7abb3a5dfd6f0439e9
- <u>http://interpret.maps.arcgis.com/apps/opsdashboard/index.html#/5cdbd702f32e493f94a3057</u>
 9865fd8ee