HARNESSING INNOVATIVE 3-DIMENSIONAL DIGITAL DESIGN TO REDUCE SEWAGE OVERFLOWS

Margaret Cobeldick, Reginald Barry and Albert Ho (Aurecon New Zealand Ltd)



Bringing ideas to life

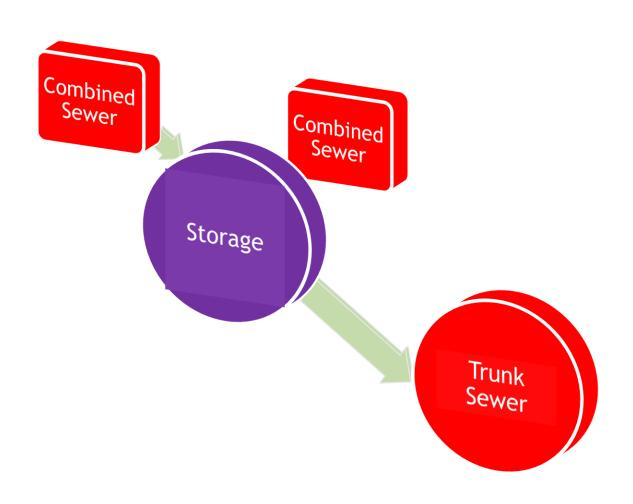






The Project

The current set up....and the future.



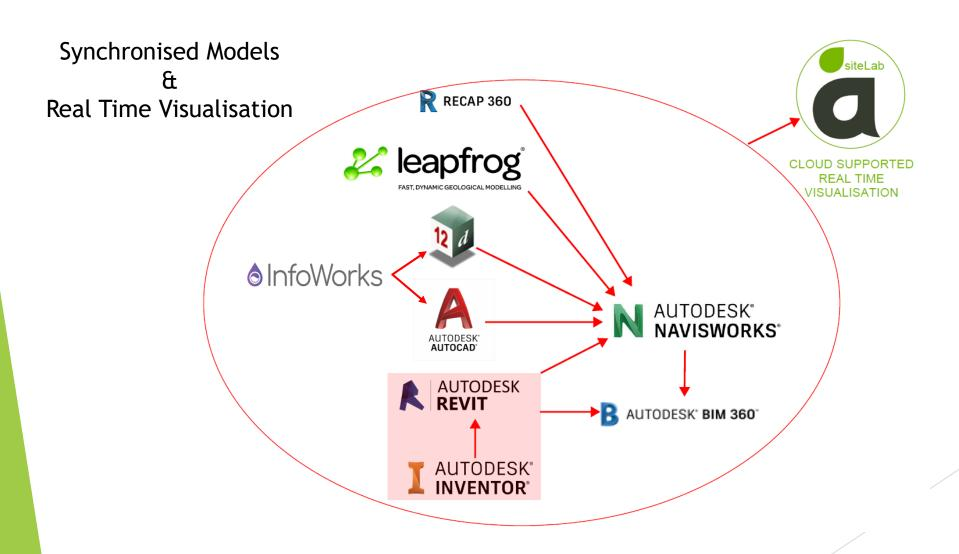


The Design Constraints

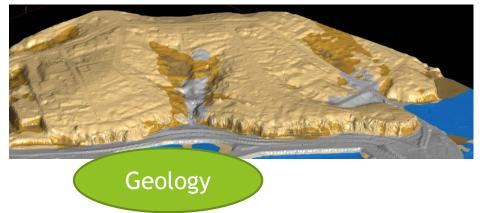
- Compressed design programme
- High construction risk utilities, geotechnical
- Safety in Design
- Integration from many specialists electrical, mechanical, geotechnical, structural, hydraulic, odour, etc.
- Very interested stakeholders seeking deep engagement

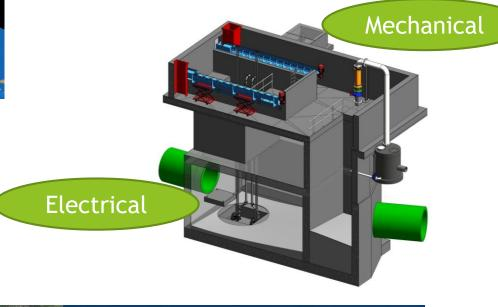
Traditional design would be slow and less accurate

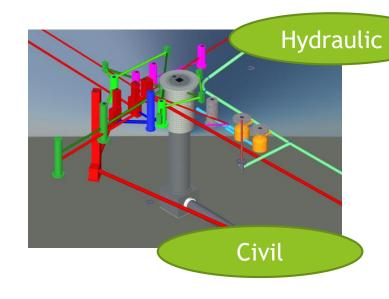
Knitting it all Together



3D Digital Modelling








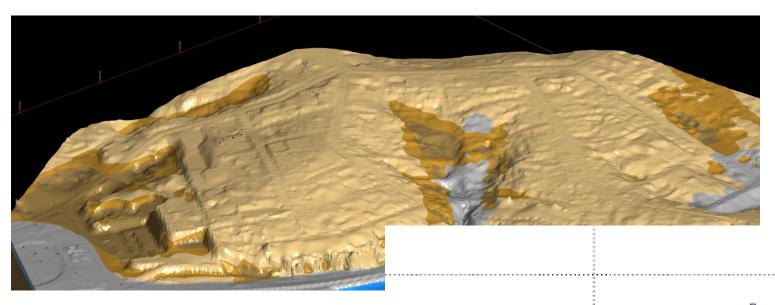


Aerial photogrammetry and terrestrial LiDAR scanning

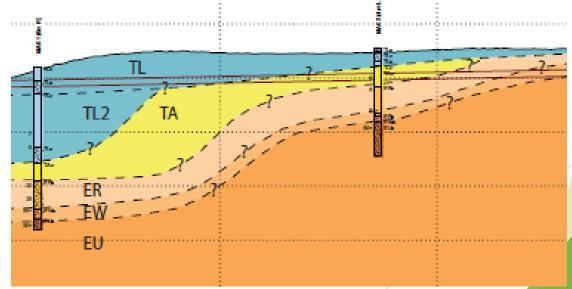


- Compressed design programme
- Safety in Design
- Very interested stakeholders seeking deep engagement

Digital 3D geology tools and aerial photogrammetry

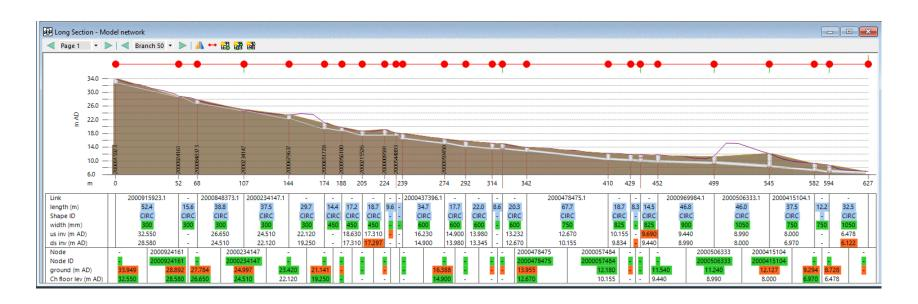


- Compressed design programme
- High construction risk utilities, geotechnical
- Integration from many specialists - geotechnical, structural, hydraulic, etc.



Hydraulic modelling and design

- Integration from many specialists electrical, mechanical, geotechnical, structural, hydraulic, odour, etc.
- Very interested stakeholders seeking deep engagement



VR Model



Very interested stakeholders seeking deep engagement

Benefits of our Design Approach

- Faster integration of many design packages accurately and quickly
- Avoided design clashes
- Supported Safety in Design
- Better management of geotech and utilities traditionally greatest construction risks
- Benefited stakeholder engagement
- We look forward to seeing how it will support the construction team

aurecon

Bringing ideas to life

The End
Any Questions?